LARGE-SCALE DEVELOPMENT DESIGN DF THE CASALINI OFFICE WAREHOUS TONTITOWN, ARKANSAS

CONTACT LIST:

<u>CITY OF TONTITOWN</u> PLANNING AND ZONING DEPARTMENT 201 E. HENRI DE TONTI BLVD. P.O. BOX 127 TONTITOWN, ARKANSAS 72770 PHONE: (479) 361-2996 FAX: (501) 421-8774

PARKS AND RECREATION PHONE: (479) 361-2700

STREETS DEPARTMENT 235 W. HENRI DE TONTI P.O. BOX 305 TONTITOWN, ARKANSAS 72770 PHONE: (479) 361-2700 FAX: (501) 421-0012

TONTITOWN WATER UTILITY 201 E. HENRI DE TONTI BLVD. P.O. BOX 127 TONTITOWN, ARKANSAS 72770 PHONE: (479) 361-2996 FAX: (501) 421-8774

TONTITOWN AREA FIRE DEPARTMENT P.O. BOX 42 TONTITOWN, ARKANSAS 72770 PHONE: (479) 361-2185 FAX: (479) 361-5966

GAS COMPANY: SOURCE GAS CONTACT: JAMES BOYD P.O. BOX 13288 FAYETTEVILLE, AR 72703-1002 PHONE: (479) 582-8647 FAX: (479) 521-9655

ELEPHONE COMPANY SBC (SOUTHWESTERN BELL) CONTACT: MR. LARRY STROUG 627 WHITE ROAD SPRINGDALE, AR 72766 PHONE: (479) 442-1977

CENTURYTEL TEL DANNY GOFF 479-524-4198

ELECTRIC COMPANY: OZARKS ELECTRIC COOPERATIVE CONTACT: MR. MIKE PHIPPS PHONE: (479) 273-2421

CABLE_COMPANY: COX COMMUNICATIONS CONTACT: MR. DOUG ELLISON 4901 S.48TH STREET SPRINDGALE, AR 72762 PHONE: (479)871-3466 FAX: (479) 872-0174

U.S. ARMY CORPS OF ENGINEERS: CONTACT: MS. JOYCE PERSER 700 W. CAPITAL LITTLE ROCK, AR 72203 PHONE: (501) 324-5296 FAX: (501) 324-6013

<u>CIVIL ENGINEER:</u> CIVIL DESIGN ENGINEERS, INC. CONTACT: FERDINAND FOURIE, P.E. 4024 WAGON WHEEL ROAD SPRINGDALE, AR 72762 PHONE: (479) 381-1066

ARCHITECT: CORE ARCHITECTS, INC. 1800 S. 52ND STREET, SUITE 400 ROGERS. AR 72758 PHONE: (479) 631-2673

OWNER/DEVELOPER:

PLBTP, LLC. CONTACT : BRETT HASH 12881 HIGHWAY 112 CAVE SPRINGS, AR 72128

PLANS PREPARED BY:



P.O. BOX 56 CAVE SPRINGS, ARKANSAS 72718 PHONE: (479) 381-1066

DEVELOPER:



1499 S. MAIN STREET CAVE SPRINGS, ARKANSAS 72718 PHONE: (706) 333-5373

DATE OF EXECUTION: _____

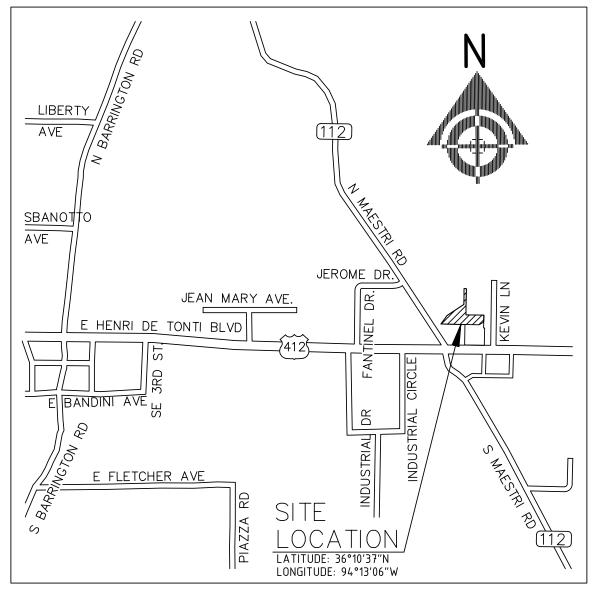
SIGNED

SIGNED:

A PART OF LOT 1B OF THE CASALINI ADDITION RECORDED IN PLAT BOOK 2021 AT PAGE 42460, CITY OF TONTITOWN, WASHINGTON COUNTY, ARKANSAS. MORE PARTICULARLY DESCRIBED AS FOLLOWS:

BEGINNING AT AN IRON PIN FOUND AT THE MOST EASTERLY NORTHEAST CORNER OF SAID LOT 1B; THENCE S02°33'03"W 90.12 FEET TO AN IRON PIN FOUND; THENCE S61°48'13"W 67.87 FEET TO AN IRON PIN FOUND; THENCE N87°31'49"W PASSING AT A DISTANCE OF 182.58 FEET TO AN IRON PIN FOUND FOR A TOTAL DISTANCE OF 202.97; THENCE N03°05'59"E 113.28 FEET TO AN IRON PIN FOUND; THENCE N87°40'18"W 213.35 FEET TO AN IRON PIN FOUND; THENCE N58°07'07"E 258.12 FEET TO AN IRON PIN FOUND; THENCE NO2°30'28"E 204.33 FEET TO AN IRON PIN FOUND; THENCE S87°30'23"E 30.01 FEET TO AN IRON PIN FOUND; THENCE S02°29'46"W 337.88 FEET TO AN IRON PIN FOUND; THENCE S87°30'21"E 230.48 FEET TO THE POINT OF BEGINNING, CONTAINING 1.31 ACRES, MORE OR LESS. SUBJECT TO ANY EASEMENTS, COVENANTS OR RESTRICTIONS OF RECORD OR FACT.

REVISION 1 APRIL 11, 2023 FOR REVIEW



VICINITY MAP N.T.S.

BASIS OF BEARINGS: ARKANSAS STATE PLANE NORTH COORDINATE SYSTEM. CONVERGENCE ANGLE: -1'17'26" COMBINED SCALE FACTOR: 0.99993187

CERTIFICATE OF APPROVAL:

PURSUANT TO THE TONTITOWN SUBDIVISION REGULATIONS AND ALL OTHER CONDITIONS AND APPROVAL HAVING BEEN COMPLETED, THIS DOCUMENT IS HEREBY ACCEPTED. THIS CERTIFICATE IS HEREBY EXECUTED UNDER THE AUTHORITY OF THE SAID RULES AND REGULATIONS.

TONTITOWN PLANNING **COMMISSION CHAIRMAN**

MAYOR, CITY OF TONTITOWN

RECORDER/TREASURER CITY OF TONTITOWN

SURVEY DESCRIPTION P.N. 830-37577-000, P.N. 830-37575-005 & P.N. 830-37574-000

CERTIFICATE OF PRELIMINARY ENGINEERING ACCURACY:

I, _____, HEREBY CERTIFY THAT THIS PLAN CORRECTLY REPRESENTS A PLAN MADE UNDER MY DIRECTION AND ENGINEERING REQUIREMENTS OF THE TONTITOWN SUBDIVISION REGULATIONS HAVE BEEN COMPLIED WITH.

DATE OF EXECUTION: _____

SIGNED: ____

REGISTERED ENGINEER STATE OF ARKANSAS REGISTRATION NO. : 12538

CERTIFICATE OF PRELIMINARY SURVEY ACCURACY:

, HEREBY CERTIFY THAT THIS PLAT CORRECTLY REPRESENTS A BOUNDARY SURVEY MADE BY ME AND ALL MONUMENTS SHOWN HEREON ACTUALLY EXIST AND THEIR LOCATION, SIZE, TYPE AND MATERIAL ARE CORRECTLY SHOWN.

DATE OF EXECUTION: _____

REGISTERED LAND SURVEYOR

STATE OF ARKANSAS

SIGNED: _____

STATE OF ARKANSAS REGISTRATION NO. : _____

FLOOD CERTIFICATION

THIS PROPERTY IS NOT LOCATED WITHIN ANY PRESENTLY ESTABLISHED 100-YEAR FLOOD PLAIN, AS DETERMINED BY SCALING THE NATIONAL FLOOD INSURANCE PROGRAM, FLOOD INSURANCE RATE MAP FOR WASHINGTON COUNTY, ARKANSAS AND INCORPORATED AREAS.

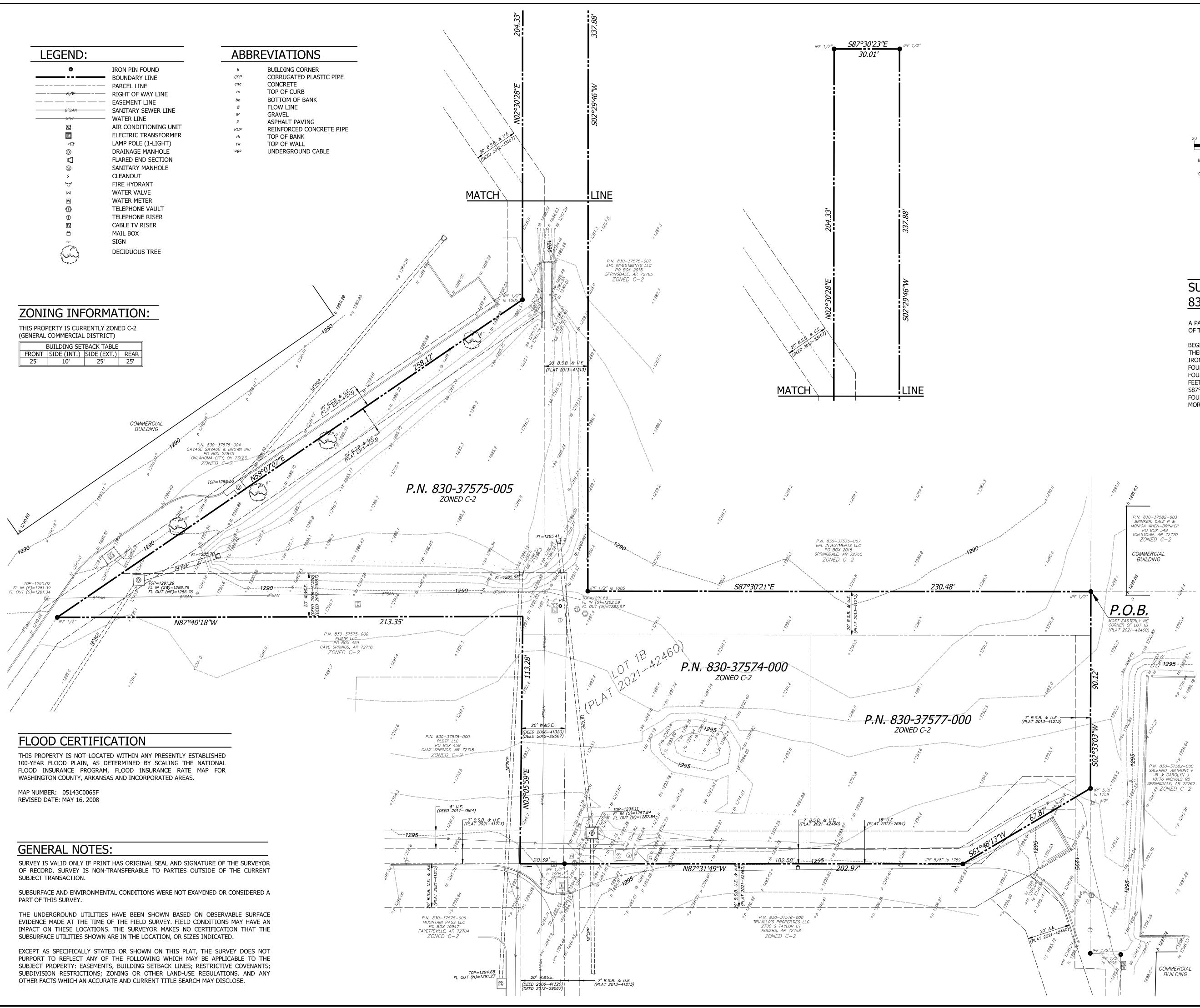
MAP NUMBER: 05143C0065F REVISED DATE: MAY 16, 2008

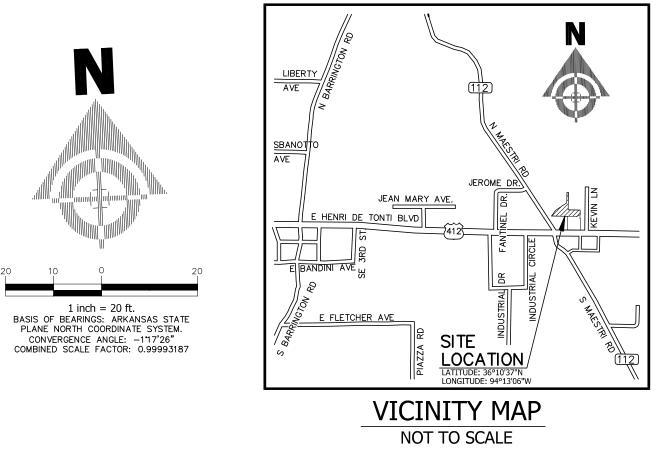
<text></text>	NO. DATE BY CKD DESCRIPTION REVI 04-12-23 FF FF REVISED PER CITY TECHNICAL PLAT REVIEW	CIVIL DESIGN ENGINEERS, INC, Springdale, Arkansas
SHEET INDEX 1. C1.0 - COVER SHEET 2. SURVI - TOPOGRAPHIC AND BOUNDARY SURVEY 3. C2.0 - SITE PLAN 4. C3.0 - GRADING PLAN 5. C3.1 - STORM SEWER PLAN AND PROFILE 1 6. C4.0 - UTILITY PLAN 7. C5.0 - LANDSCAPE PLAN 8. C5.1 - LANDSCAPE DETAILS AND SPECIFICATIONS 9. C6.0 - DETAIL SHEET 1 10. C6.1 - DETAIL SHEET 2 IMPROPERTY. SHEPT PLAN NOTES: IN NO WETLANDS WERE FOUND ON THE PROPERTY. IN NO WETLAND CONSTITUTE OF THE COMPLETE AND CERTIFICE BY PROPERTY. <	THE CASALINI OFFICE WAREHOUSE TONTITOWN, ARKANSAS	COVER SHEET
 B. CHANNELS, DETENTION PONDS, RETENTION PONDS, SEDMENT BASINS ETC. REQUER SOD TO THE 100-YEAR WATER SURFACE LEEVATION WITHIN 2-WEEKS (14-DAYS) AFTER THE POND IS BUILT, AND MUST BE INSTALLED AT THE BEGINNING OF THE FROMEOR UNDER FASIBLE. A. APROVED VENCLE ACCESS FOR FIRE FRONTING SHALL BE PROVIDED TO ALL CONSTRUCTION OR DEMOLITION STRESS. VENCLE ACCESS SHALL BE PROVIDED TO MITHIN 100-FEET OF TEMPORARY OR PERMANENT FIRE PORTING SUBJECT WATER SUPERATION OR DEMOLITION STRESS. SHALL BE F SUBBOD BIG BEFRICLE LOADING UNDER ALL WEATHER CONDITIONS, VENCLE ACCESS SHALL DE MANTAINED UNTL. DERMANENT FIRE APPARATUS ACCESS ROADS ARE AVAILABLE (FC 2012 3312.1) 10. AN APPROVED WATER SUPPLY FOR FIRE PROTECTION, DIHER TEMPORARY OR PERMANENT, SHALL BE MADE AVAILABLE AS SOON AS CONBUSTIBLE MATERAL ARRYES ON THE SILE IFC 2012 3312.1) 11. BINDER COURSE ASPHALT OR CONGRETE PAVEMENT WILL BE INSTALLED BEFORE COMBUSTIBLES ARE ALLOWED ON SUBJECTION. 12. WHERE PUBLIC STREETS END FOR FUTURE STREET EXTENSION SICH CENTERED AT THE END OF THE RIGHT-OF-WAY 13. WHERE PUBLIC STREETS END FOR FUTURE STREET EXTENSION SICH CENTERED AT THE END OF THAT RIGHT OF AVAILABLE OF ASPHALT TO EDGE OF ASPHALT. 14. PHOST SION. 15. MICR SUBWALKS, TRALLS, OR SDEPATHS END, INCLUDE "SIDEWALK ENDS' SION. 16. PUBLIC STREETS AND ALLEYWAYS SHALL HAVE 24-FT OF DRIVABLE SURFACE FOR TWO-WAY TRAFFIC. THIS DOES NOT INCLUDE THE CURB AND GUTTER AND IS MEASURED FROM EDGE OF ASPHALT TO EDGE OF ASPHALT. 15. PUBLIC STREETS AND ALLEYWAYS SHALL HAVE 24-FT OF DRIVABLE SURFACE FOR TWO-WAY TRAFFIC. THIS DOES NOT INCLUDE THE CURB AND GUTTER AND IS MEASURED FROM EDGE OF ASPHALT TO EDGE OF ASPHALT. 16. PUBLIC STREETS AND ALLEYWAYS SHALL HAVE 24-FT OF DRIVABLE SURFACE FOR TWO-WAY TRAFFIC. THIS DOES NOT INCLUDE THE CURB AND GUTTER AND IS MEASURED FROM EDGE OF ASPHALT TO EDGE OF ASPHALT. 17. PUBLIC STREETS AND ALLEYWAYS SHALL HAVE 24-FT OF DRIVABLE ON THE AND IS MEASURED FROM EDGE OF A	is no and Know what's Call be 800-48 Arkansas www.arko DATE 04-11-2023 DESIGNED FF SC/ AS No PROJE	Design Free Providence

FERDINAND FOURIE 04-12-23 ARKANSAS REGISTERED PROFESSIONAL ENGINEER NO. 12538

C1.0

SHEET





SURVEY DESCRIPTION P.N. 830-37577-000, P.N. 830-37575-005 & P.N. 830-37574-000


A PART OF LOT 1B OF THE CASALINI ADDITION RECORDED IN PLAT BOOK 2021 AT PAGE 42460, CITY OF TONTITOWN, WASHINGTON COUNTY, ARKANSAS. MORE PARTICULARLY DESCRIBED AS FOLLOWS:

BEGINNING AT AN IRON PIN FOUND AT THE MOST EASTERLY NORTHEAST CORNER OF SAID LOT 1B; THENCE S02°33'03"W 90.12 FEET TO AN IRON PIN FOUND; THENCE S61°48'13"W 67.87 FEET TO AN IRON PIN FOUND; THENCE N87°31'49"W PASSING AT A DISTANCE OF 182.58 FEET TO AN IRON PIN FOUND FOR A TOTAL DISTANCE OF 202.97; THENCE N03°05'59"E 113.28 FEET TO AN IRON PIN FOUND; THENCE N87°40'18"W 213.35 FEET TO AN IRON PIN FOUND; THENCE N58°07'07"E 258.12 FEET TO AN IRON PIN FOUND; THENCE N02°30'28"E 204.33 FEET TO AN IRON PIN FOUND; THENCE S87°30'23"E 30.01 FEET TO AN IRON PIN FOUND; THENCE S02°29'46"W 337.88 FEET TO AN IRON PIN FOUND; THENCE S87°30'21"E 230.48 FEET TO THE POINT OF BEGINNING, CONTAINING 1.31 ACRES, MORE OR LESS. SUBJECT TO ANY EASEMENTS, COVENANTS OR RESTRICTIONS OF RECORD OR FACT.

OWNER:


PARCEL NUMBERS 830-37577-000, 830-37575-005 & 830-37574-000

PLBTP LLC P.O. BOX 459 CAVE SPRINGS, AR 72718



OF AUT

PAYA INC

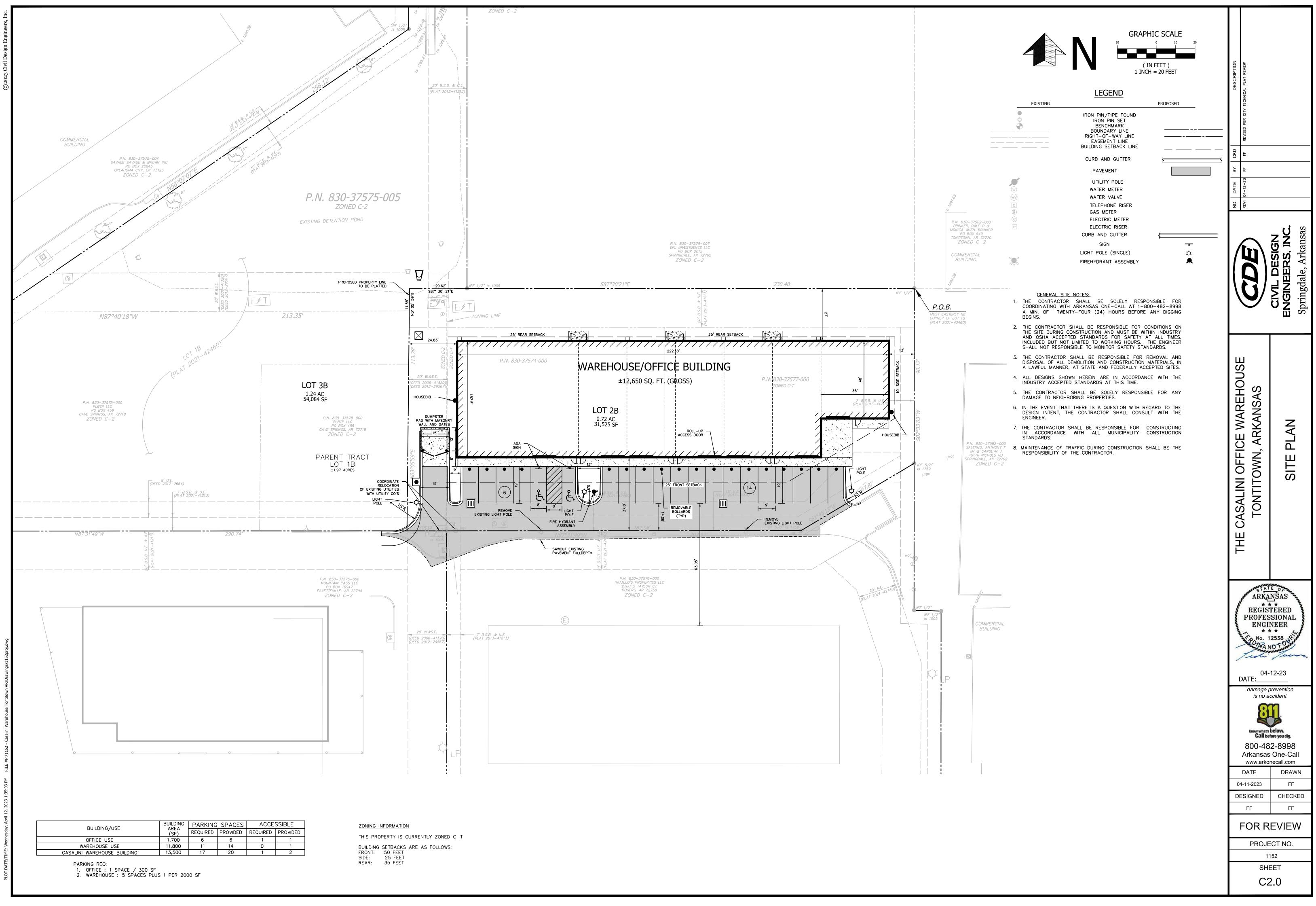


SURVEYOR'S DECLARATION:

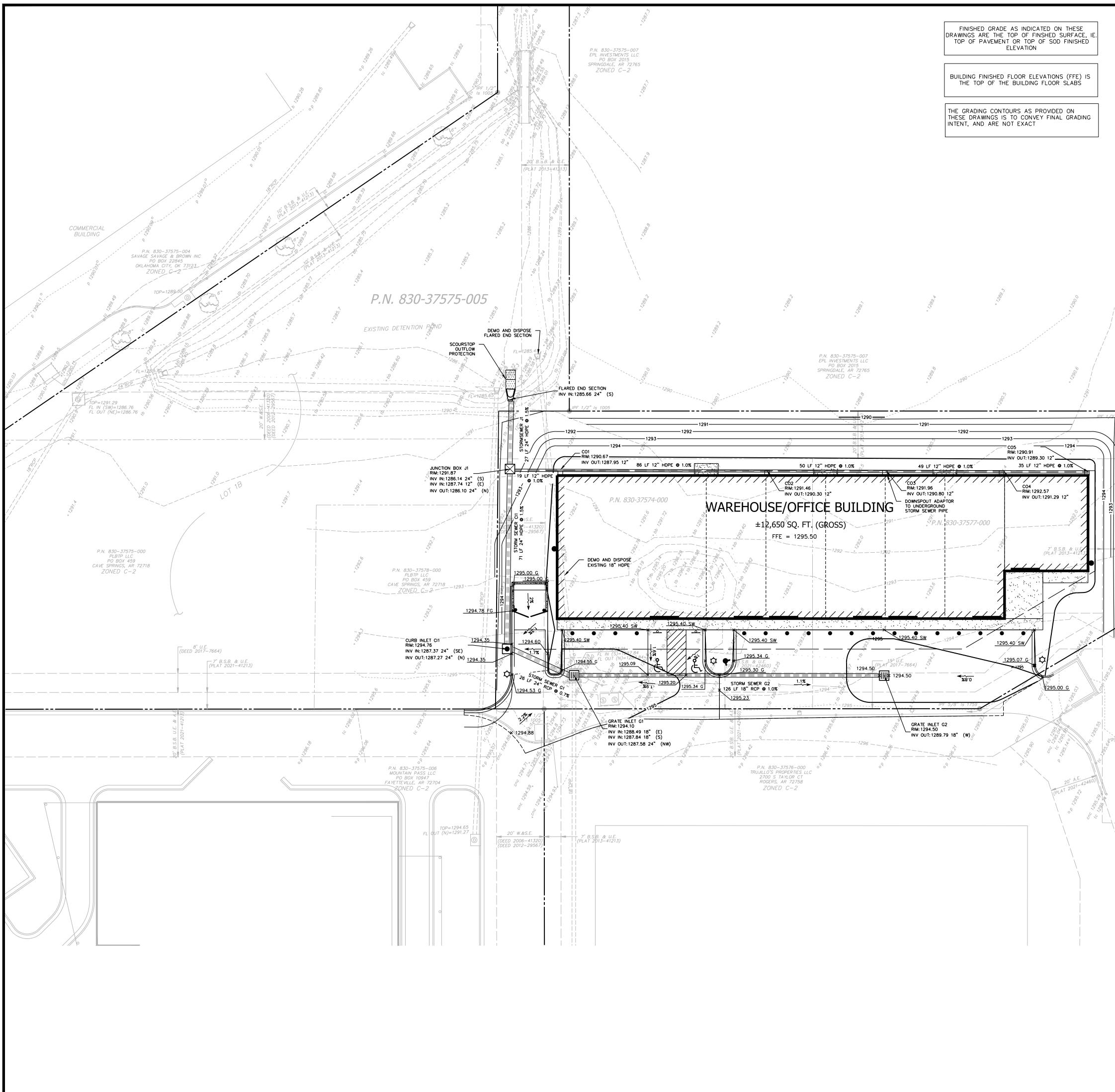
I, LAZARO G. PAYA, HEREBY CERTIFY THAT THIS PLAT CORRECTLY REPRESENTS A BOUNDARY SURVEY MADE BY ME. BOUNDARY MARKERS AND LOT CORNERS SHOWN HEREON ACTUALLY EXIST, THEIR LOCATION, TYPE AND MATERIAL ARE CORRECTLY SHOWN, THIS MAP IS A TRUE REPRESENTATION OF THE TOPOGRAPHIC AND PHYSICAL FEATURES AS FOUND IN THE FIELD, AND ALL MINIMUM REQUIREMENTS OF THE ARKANSAS MINIMUM STANDARDS FOR LAND SURVEYORS HAVE BEEN MET.

DATE OF EXECUTION: ______ SIGNED: _____

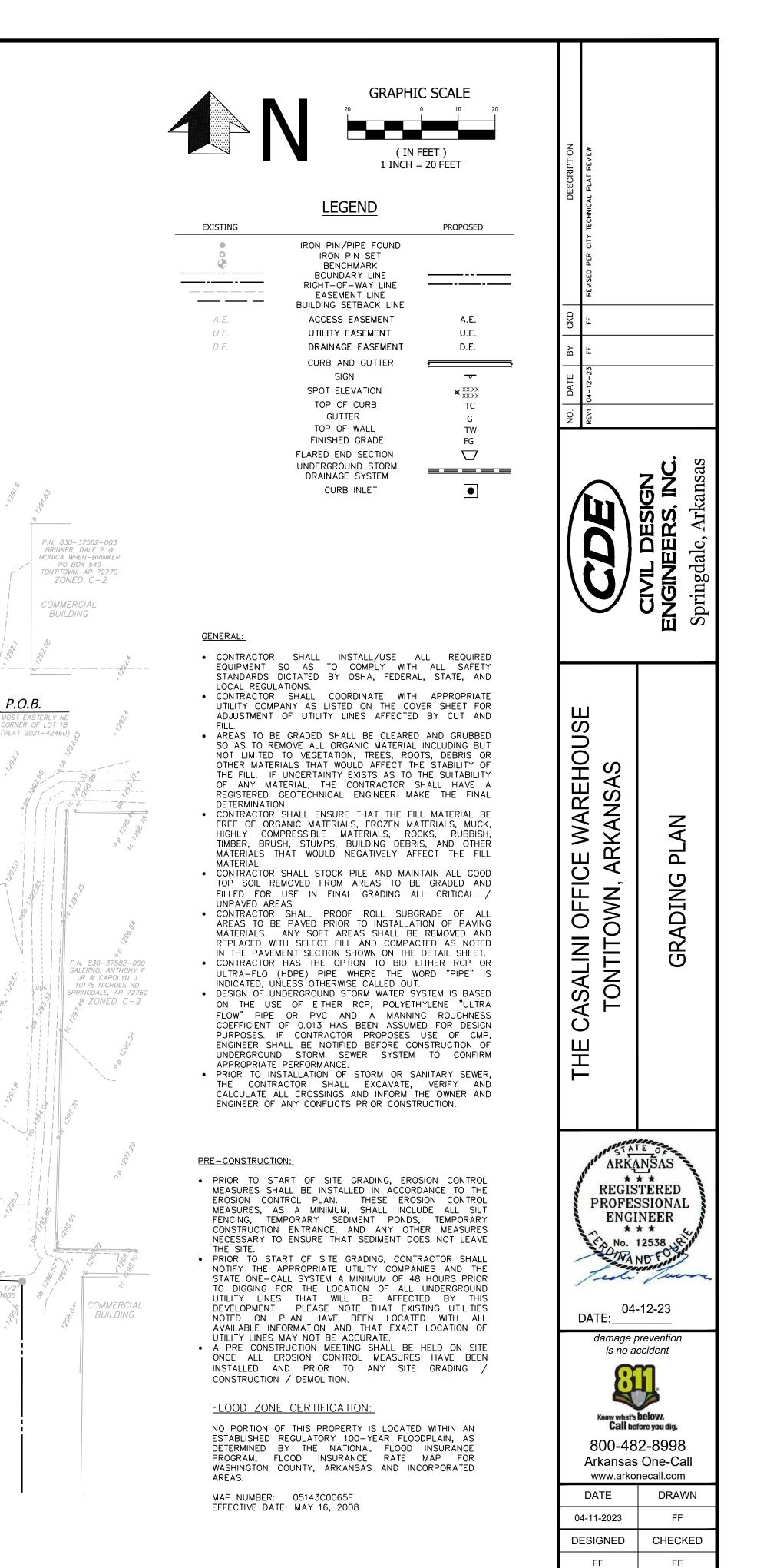
	LICENSED PROFESSIONAL SURVEYOR NO. 1380				
	STATE OF ARKANS	SAS			
	DΔ	A INC.			
	www.paya-inc.com				
	(479) 696-9138				
	mail@paya-inc.com				
	P.O. BOX 13 – CAVE SPRINGS, AR – 72718				
TOPOGRAPHIC/BOUNDARY					
	SURVE				
	SURVE				
A PART OF LOT	SURVE	Y			
A PART OF LOT RECORDED IN PL	SURVE 1B OF THE (AT BOOK 202	Y CASALINI ADDITION			
A PART OF LOT RECORDED IN PL	SURVE 1B OF THE (AT BOOK 202	Y CASALINI ADDITION 21 AT PAGE 42460			
A PART OF LOT RECORDED IN PL TONTITOWN, WA	SURVE 1B OF THE (AT BOOK 202 SHINGTON CO PLBTP LLC	Y CASALINI ADDITION 21 AT PAGE 42460			







.OT DATE/TIME: Wednesday, April 12, 2023 1:38:21 PM FILE #P:\1152 - Casalini Warehouse Tontitown AR\Drawings\



WETLAND CERTIFICATION:

NO PORTION OF THIS PROPERTY IS LOCATED WITHIN DESIGNATED WATERS OF THE UNITED STATES OR WETLANDS REQUIRING PERMITTING THROUGH THE U.S. CORPS OF ENGINEERS. FOR REVIEW

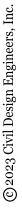
PROJECT NO.

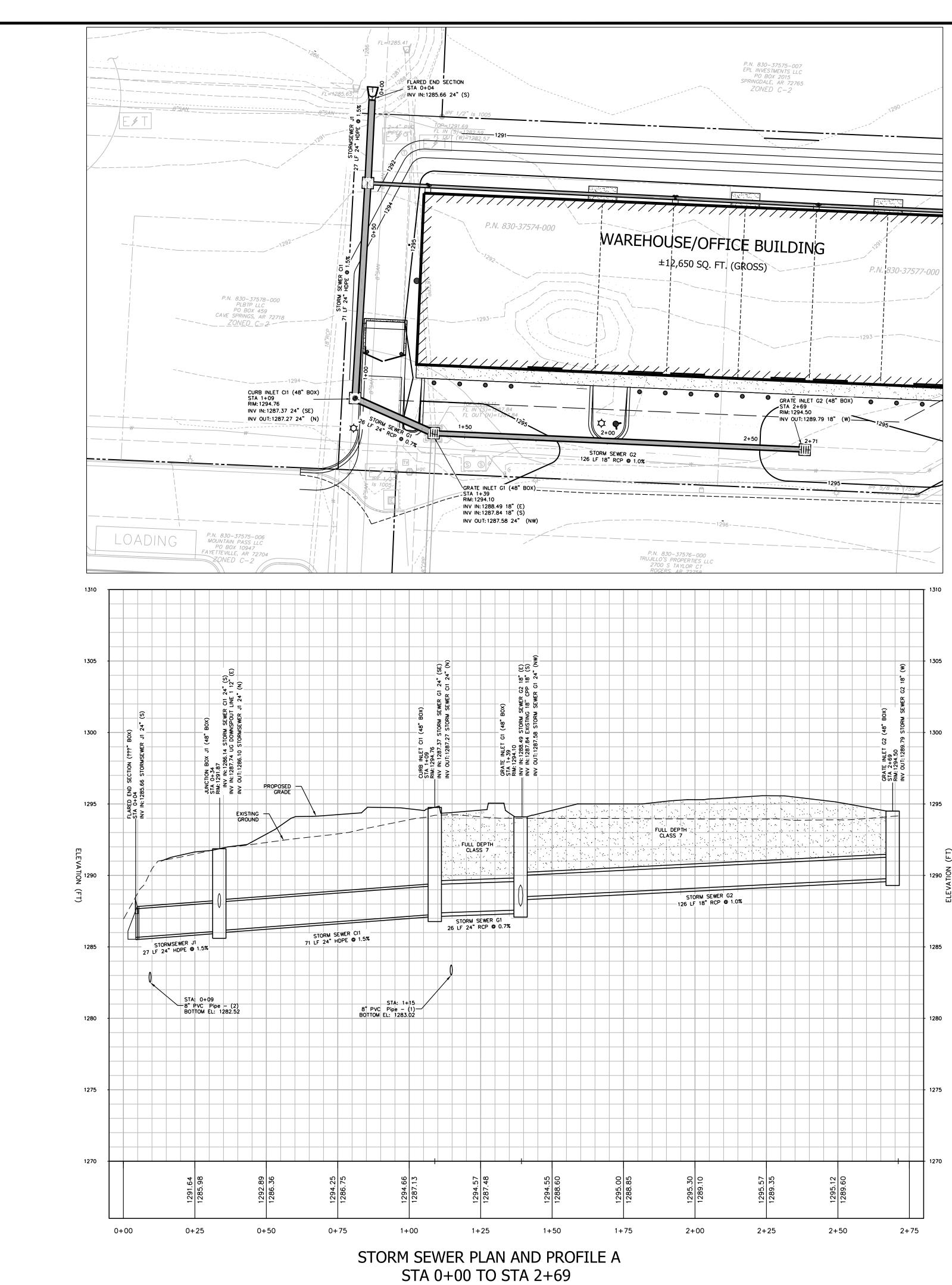
1152

SHEET

C3.0





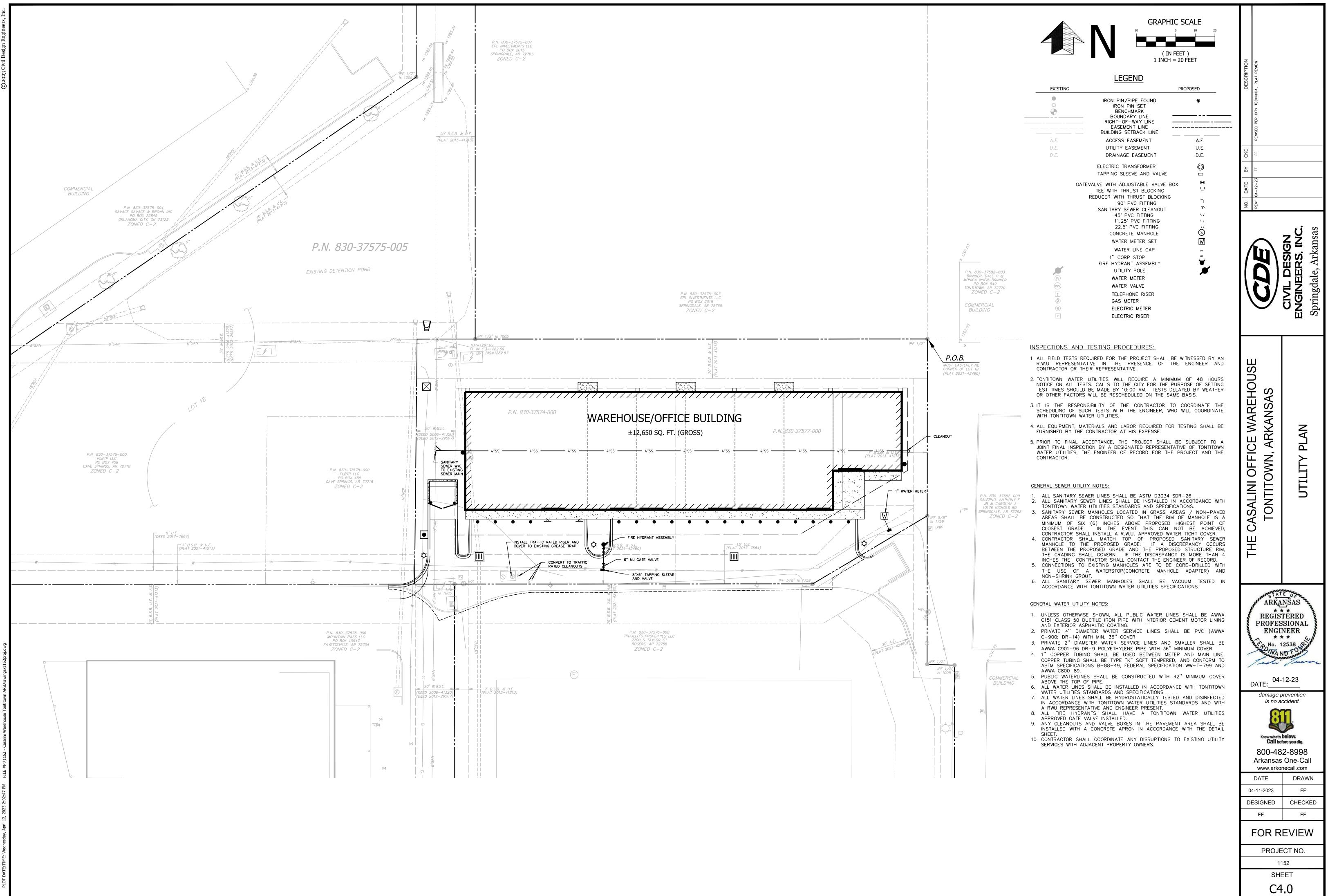


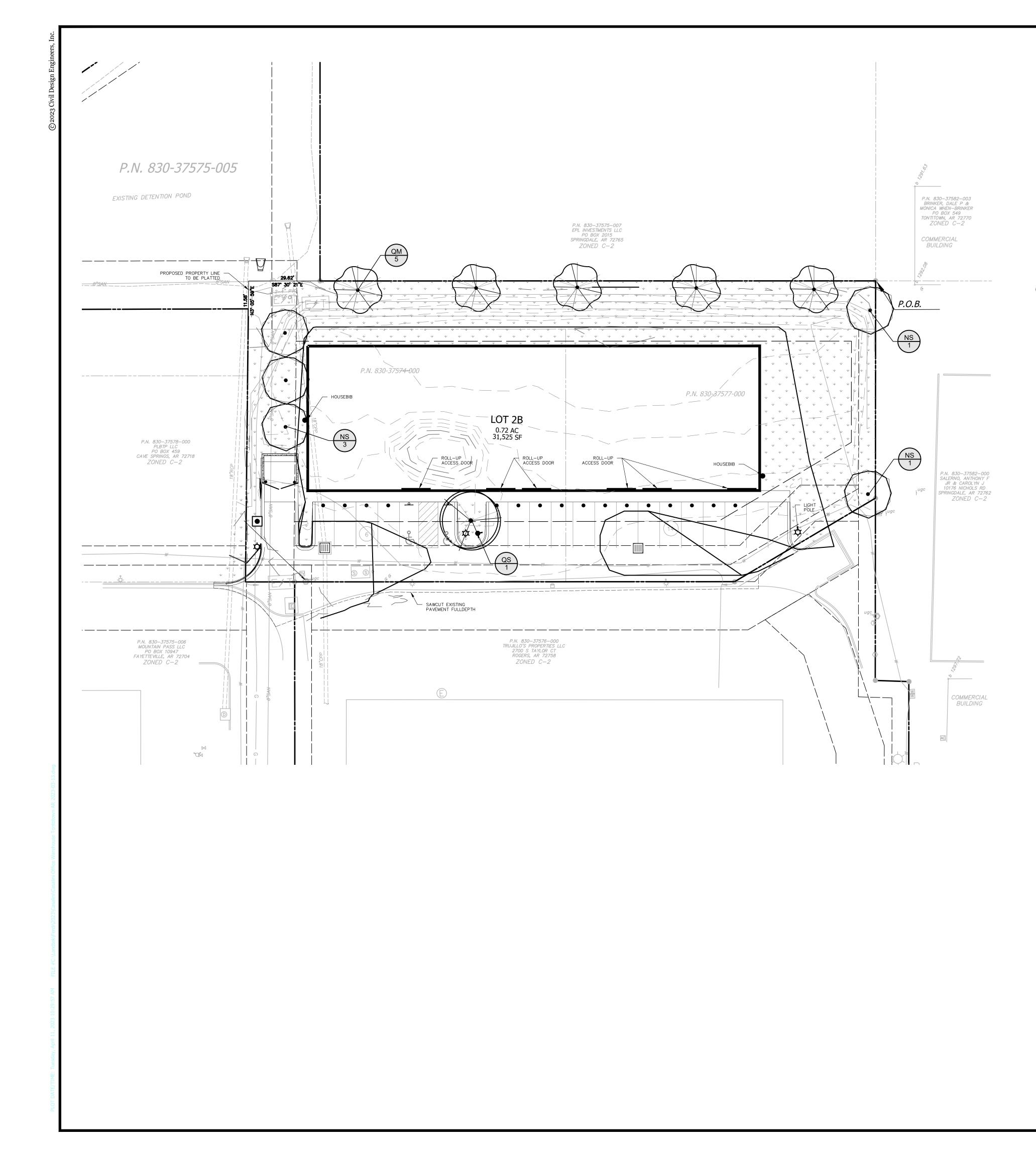
HORIZONTAL SCALE : 1"=20' VERTICAL SCALE : 1"=4'

ngdale Spri Ш $\overline{}$ PLAN AND PROFILE CASALINI OFFICE WAREHOUSE TONTITOWN, ARKANSAS STORM SEWER THE ARKANSAS * * * REGISTERED PROFESSIONAL ENGINEER No. 12538 ech' 04-12-23 DATE:_____ damage prevention is no accident Know what's below. Call before you did 800-482-8998 Arkansas One-Call www.arkonecall.com DRAWN DATE 02-15-2023 FF CHECKED DESIGNED FF FF FOR REVIEW PROJECT NO. 1152 SHEET C3.1

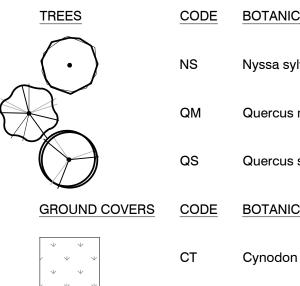
GRAPHIC SCALE

(IN FEET) 1 INCH = 20 FEET





PLANT SCHEDULE



LANDSCAPE CALCULATIONS PERIMETER TREES (REAR / SIDES) 1 TREE EVERY 50 LINEAR FEET OF SIDE & REAR PROPERTY LINE WEST PERIMETER 125 LF / 50 = 3 TREES REQUIRED NORTH PERIMETER 260 LF / 50 = 5 TREES REQUIRED

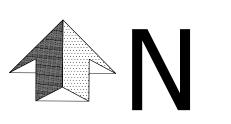
SOUTH PERIMETER 90 LF / 50 = 2 TREES REQUIRED STREET TREES: 1 TREE + 5 SHRUBS EVERY 30 LINEAR FEET OF STREET FRONTAGE N/A*

PARKING LOT TREES: 1 TREE PER 15 PARKING SPACES 20 PARKING SPACES / 15 = 1 TREES REQUIRED (1 TREE PROVIDED)

BUILDING FRONTAGE LANDSCAPING: LANDSCAPING SPAN 25% OF BUILDING FRONTAGE 225 L.F. x 25% = 56 L.F. LANDSCAPING REQUIRED (56 L.F. OF LANDSCAPING AREA PROVIDED *PROPERTY DOES NOT FRONT A ROAD

LANDSCAPE GENRAL NOTES

- CONTACTING ARKANSAS ONE-CALL TO CONFIRM ALL UTILITIES. 2. ALL PLANTS MUST BE HEALTHY, VIGOROUS AND FREE OF PESTS AND DISEASE.
- 3. TANDARDS SET FORTH IN "AMERICAN STANDARD FOR NURSERY STOCK REPRESENT GUIDELINE SPECIFICATIONS ONLY AND SHALL CONSTITUTE MINIMUM QUALITY REQUIREMENTS FOR PLANT MATERIAL. 4. ALL PLANTS MUST BE CONTAINER GROWN OR BALLED AND BURLAPPED AS INDICATED ON THE PLANT LIST.
- ACCEPTABLE WITHOUT PRIOR APPROVAL FROM URBAN FORESTRY. 6. ALL TREES MUST BE STRAIGHT TRUNKED AND FULL HEADED, UNLESS SPECIFIED OTHERWISE, AND MUST MEET ALL REQUIREMENTS
- SPECIFIED ON PLANS. 7. ALL TREES AND SHRUBS SHALL BE INSTALLED PER STANDARD CITY OF FAYETTEVILLE PLANTING DETAILS.
- PLACED IMMEDIATELY ADJACENT TO TREE TRUNKS, BUT SHALL BE KEPT AT LEAST 3" FROM ROOT COLLAR AT THE SOIL LINE.
- 11. ALL PLANTING BEDS SHALL BE CONTAINED BY EDGING MATERIAL OTHER THAN VEGETATION. 12. PRIOR TO CONSTRUCTION, THE CONTRACTOR SHALL BE RESPONSIBLE FOR LOCATING ALL UNDERGROUND UTILITIES AND SHALL AVOID DAMAGE TO ALL UTILITIES DURING THE COURSE OF THE WORK. THE CONTRACTOR IS RESPONSIBLE FOR REPAIRING ANY AND ALL DAMAGE
- THE OWNER. 13. THE CONTRACTOR IS RESPONSIBLE FOR VERIFYING ALL QUANTITIES SHOWN ON THESE PLANS BEFORE PRICING THE WORK.
- 15. THE CONTRACTOR SHALL COMPLETELY GUARANTEE ALL PLANT MATERIAL FOR A PERIOD OF ONE (1) YEAR BEGINNING ON THE DATE OF
- UTILITIES AND SITE LIGHTING CONDUITS BEFORE CONSTRUCTION BEGINS. 18. ALL 3:1 SLOPES OR GREATER ARE TO BE PLANTED WITH 100% BERMUDA GRASS SOD.
- 20. ALL AREAS TO BE SEEDED SHALL RECEIVE 4" OF TOPSOIL AND BE GRADED PER THE GRADING PLAN. 21. IRRIGATION SHALL BE EITHER AN UNDERGROUND AUTOMATIC SYSTEM OR SHALL UTILIZE HOSE BIBS EVERY 100' AS REQUIRED BY
- FAYETTEVILLE LANDSCAPE ORDINANCE.



GRAPHIC SCALE (IN FEET)

1 INCH = 20 FEET

BOTANICAL / COMMON NAME	CALIPER	ROOT	HEIGHT	QTY
Nyssa sylvatica / Black Gum	2.5" Cal.	B&B or Cont.	8`-10`	5
Quercus macrocarpa / Burr Oak	2.5" Cal.	B&B or Cont.	10` min.	5
Quercus shumardii / Shumard Red Oak	2.5" Cal.	B&B or Cont.	10` minimum	1
BOTANICAL / COMMON NAME		QTY		
Cynodon dactylon `Tif 419` / Bermuda Grass		12,231 sf		

3 TREES PROVIDED 5 TREES PROVIDED 2 TREES PROVIDED

1. CONTRACTOR SHALL CONFIRM THE LOCATION OF ALL UTILITIES PRIOR TO STARTING ANY WORK. THE CONTRACTOR IS RESPONSIBLE FOR

5. ALL REQUIRED TREES SHALL BE 2" MINIMUM CALIPER, WITH A SINGLE DOMINATE CENTRAL LEADER. MULTI LEADERED TREES WILL NOT BE

 ALL PLANTS ARE SUBJECT TO THE APPROVAL OF THE LANDSCAPE ARCHITECT BEFORE, DURING, AND AFTER CONSTRUCTION.
 ALL PLANTING AREAS MUST BE COMPLETELY MULCHED WITH A 4" LAYER OF ORGANIC HARDWOOD MULCH. MULCH SHALL BE NOT BE 10. ALL PROPOSED PLANTING AREAS COVERED BY GRASS SHALL HAVE THE SOD COMPLETELY REMOVED BEFORE PLANTING BEGINS.

TO UTILITIES, STRUCTURES, SITE APPURTENANCES, ETC. WHICH OCCURS AS A RESULT OF THE LANDSCAPE CONSTRUCTION AT NO COST TO 14. THE CONTRACTOR IS RESPONSIBLE FOR FULLY MAINTAINING ALL PLANTING MATERIAL (INCLUDING BUT NOT LIMITED TO: WATERING, SPRAYING, MULCHING, FERTILIZING, ETC.) IN ALL PLANTING AREAS AND LAWN AREAS UNTIL THE WORK IS ACCEPTED IN TOTAL BY THE

TOTAL ACCEPTANCE. THE CONTRACTOR SHALL PROMPTLY MAKE ALL REPLACEMENTS BEFORE OR AT THE END OF THE GUARANTEE PERIOD. 16. ANY PLANT MATERIAL WHICH DIES, TURNS BROWN, OR DEFOLIATES (PRIOR TO TOTAL ACCEPTANCE OF THE WORK) SHALL BE PROMPTLY REMOVED FROM THE SITE AND REPLACED WITH MATERIAL OF THE SAME SPECIES, QUANTITY, AND SIZE AND REPLACED WITH MATERIAL OF THE SAME SPECIES, QUANTITY, AND SIZE AND REPLACED WITH MATERIAL OF THE SAME SPECIES, QUANTITY, AND SIZE AND REPLACED WITH MATERIAL OF THE SAME SPECIES, QUANTITY, AND SIZE AND REPLACED WITH MATERIAL OF THE SAME SPECIES, QUANTITY, AND SIZE AND REPLACED WITH MATERIAL OF THE SAME SPECIES, QUANTITY, AND SIZE AND REPLACED WITH MATERIAL OF THE SAME SPECIES, QUANTITY, AND SIZE AND REPLACED WITH MATERIAL OF THE SAME SPECIES, QUANTITY, AND SIZE AND REPLACED WITH MATERIAL OF THE SAME SPECIES, QUANTITY, AND SIZE AND REPLACED WITH MATERIAL OF THE SAME SPECIES, QUANTITY, AND SIZE AND REPLACED WITH MATERIAL OF THE SAME SPECIES, QUANTITY, AND SIZE AND REPLACED WITH MATERIAL OF THE SAME SPECIES, QUANTITY, AND SIZE AND REPLACED WITH MATERIAL OF THE SAME SPECIES, QUANTITY, AND SIZE AND REPLACED WITH MATERIAL OF THE SAME SPECIES, QUANTITY, AND SIZE AND REPLACED WITH MATERIAL OF THE SAME SPECIES, QUANTITY, AND SIZE AND REPLACED WITH MATERIAL OF THE SAME SPECIES, QUANTITY, AND SIZE AND REPLACED WITH MATERIAL OF THE SAME SPECIES, QUANTITY, AND SIZE AND REPLACED WITH MATERIAL OF THE SAME SPECIES, QUANTITY, AND SIZE AND REPLACED WITH AND REPLACED WITH MATERIAL OF THE SAME SPECIES, QUANTITY, AND SIZE AND REPLACED WITH AND REPLACED SPECIFICATIONS. 17. NOTIFY LANDSCAPE ARCHITECT OR DESIGNATED REPRESENTATIVE OF ANY LAYOUT DISCREPANCIES PRIOR TO ANY PLANTING. LOCATE ALL

19. ALL DISTURBED AREAS NOT DESIGNATED TO BE SODDED SHALL BE SEEDED WITH A GRASS SEED MIX CONSISTING OF 70% TURF TYPE FESCUE, 20% PERENNIAL RYE, AND 10% BERMUDA GRASS AT 5 POUNDS PER 1,000 SQUARE FEET, EXCEPT WHERE NOTED ON PLAN. DETENTION AREAS SHALL HAVE THEIR OWN SPECIFIC SEED MIX AS CALLED OUT IN THE PLANT SCHEDULE. SEEDING AMOUNTS FOR THE DETENTION AREAS SHALL FOLLOW THE SEED COMPANIES RECOMMENDED SEEDING RATE AND WATERING SCHEDULE.

22. MAINTENANCE: THE CURRENT OWNER OF THE PROPERTY SHALL BE RESPONSIBLE FOR THE ONGOING MAINTENANCE OF REQUIRED LANDSCAPING. 23. REPLACEMENT LANDSCAPING: REQUIRED LANDSCAPING THAT DIES OR IS DAMAGED SHALL BE REMOVED AND REPLACED BY THE CURRENT

OWNER OF THE PROPERTY. THE OWNER SHALL HAVE 60 DAYS FROM THE RECEIPT OF WRITTEN NOTICE ISSUED BY THE CITY TO REMOVE AND REPLACE ANY REQUIRED LANDSCAPING THAT DIES OR IS DAMAGED.



PART 1 - GENERAL

DESCRIPTION LANDSCAPE PLAN. THE WORK INCLUDES: 1. SOIL PREPARATION.

- 3. PLANTING MIXES.
- 5. MAINTENANCE.

RELATED WORK

QUALITY ASSURANCE

PLANT NAMES INDICATED: COMPLY WITH "STANDARDIZED PLANT NAMES" AS ADOPTED BY THE LATEST EDITION OF THE AMERICAN JOINT COMMITTEE OF HORTICULTURAL NOMENCLATURE. NAMES OF VARIETIES NOT LISTED CONFORM GENERALLY WITH NAMES ACCEPTED BY THE NURSERY TRADE. PROVIDE STOCK TRUE TO BOTANICAL NAME AND LEGIBLY TAGGED.

ALL PLANTS SHALL BE NURSERY GROWN UNDER CLIMATIC CONDITIONS SIMILAR TO THOSE IN THE LOCALITY OF THE PROJECT FOR A MINIMUM OF 2 YEARS.

NURSERY STOCK FURNISHED SHALL BE AT LEAST THE MINIMUM SIZE INDICATED. LARGER STOCK IS ACCEPTABLE. AT NO ADDITIONAL COST, AND PROVIDING THAT THE LARGER PLANTS WILL NOT BE CUT BACK TO SIZE INDICATED. PROVIDE PLANTS INDICATED BY TWO MEASUREMENTS SO THAT ONLY A MAXIMUM OF 25% ARE OF THE MINIMUM SIZE INDICATED AND 75% ARE OF THE MAXIMUM SIZE INDICATED.

BEFORE SUBMITTING A BID, THE CONTRACTOR SHALL HAVE INVESTIGATED THE SOURCES OF SUPPLY AND BE SATISFIED THAT THEY CAN SUPPLY THE LISTED PLANTS IN THE SIZE, VARIETY AND QUALITY AS SPECIFIED. FAILURE TO TAKE THIS PRECAUTION WILL NOT RELIEVE THE CONTRACTOR FROM THEIR RESPONSIBILITY FOR FURNISHING AND INSTALLING ALL PLANT MATERIALS IN STRICT ACCORDANCE WITH THE CONTRACT DOCUMENTS WITHOUT ADDITIONAL COST TO THE OWNER. THE LANDSCAPE ARCHITECT SHALL APPROVE ANY SUBSTITUTES OF PLANT MATERIAL, OR CHANGES IN PLANT MATERIAL SIZE, PRIOR TO THE LANDSCAPE CONTRACTOR SUBMITTING A BID.

DELIVER, STORAGE AND HANDLING TAKE ALL PRECAUTIONS CUSTOMARY IN GOOD TRADE PRACTICE IN PREPARING PLANTS FOR MOVING. WORKMANSHIP THAT FAILS TO MEET THE HIGHEST STANDARDS WILL BE REJECTED. SPRAY DECIDUOUS PLANTS IN FOLIAGE WITH APPROVED "ANTI-DESICCANT" IMMEDIATELY AFTER DIGGING TO PREVENT DEHYDRATION. DIG. PACK. TRANSPORT, AND HANDLE PLANTS WITH CARE TO ENSURE PROTECTION AGAINST INJURY. INSPECTION CERTIFICATES REQUIRED BY LAW SHALL ACCOMPANY EACH SHIPMENT INVOICE OR ORDER TO STOCK. PROTECT ALL PLANTS FROM DRYING OUT. IF PLANTS CANNOT BE PLANTED IMMEDIATELY UPON DELIVERY, PROPERLY PROTECT THEM WITH SOIL, WET PEAT MOSS, OR IN A MANNER ACCEPTABLE TO THE LANDSCAPE ARCHITECT. WATER HEELED-IN PLANTINGS DAILY. NO PLANT SHALL BE BOUND WITH ROPE OR WIRE IN A MANNER THAT COULD DAMAGE OR BREAK THE BRANCHES. COVER PLANTS TRANSPORTED ON OPEN VEHICLES WITH A PROTECTIVE COVERING TO PREVENT WIND BURN.

PROJECT CONDITIONS OPERATIONS

A COMPLETE LIST OF PLANTS, INCLUDING A SCHEDULE OF SIZES, QUANTITIES, AND OTHER REQUIREMENTS ARE SHOWN ON THE DRAWINGS. IN THE EVENT THAT QUANTITY DISCREPANCIES OR MATERIAL OMISSIONS OCCUR IN THE PLANT MATERIALS LIST, THE PLANTING PLANS SHALL GOVERN.

THE IRRIGATION SYSTEM WILL BE INSTALLED PRIOR TO PLANTING. LOCATE, PROTECT AND MAINTAIN THE IRRIGATION SYSTEM DURING PLANTING OPERATIONS. REPAIR IRRIGATION SYSTEM COMPONENTS DAMAGED DURING PLANTING OPERATIONS; AT THE CONTRACTOR'S EXPENSE. REFER TO THE IRRIGATION SPECIFICATIONS, IRRIGATION PLAN AND IRRIGATION DETAILS.

WARRANTY

REPLACE, IN ACCORDANCE WITH THE DRAWINGS AND SPECIFICATIONS, ALL PLANTS THAT ARE DEAD OR, ARE IN AN UNHEALTHY, OR UNSIGHTLY CONDITION, AND HAVE LOST THEIR NATURAL SHAPE DUE TO DEAD BRANCHES, OR OTHER CAUSES DUE TO THE CONTRACTOR'S NEGLIGENCE. THE COST OF SUCH REPLACEMENT(S) IS AT THE CONTRACTOR'S EXPENSE. WARRANT ALL REPLACEMENT PLANTS FOR 1 YEAR AFTER INSTALLATION.

WARRANTY SHALL NOT INCLUDE DAMAGE, LOSS OF TREES, PLANTS, OR GROUND COVERS CAUSED BY FIRES, FLOODS, FREEZING RAINS, LIGHTNING STORMS, WINDS OVER 75 MILES PER HOUR, WINTER KILL CAUSED BY EXTREME COLD, SEVERE WINTER CONDITIONS NOT TYPICAL OF PLANTING AREA, AND/OR ACTS OF VANDALISM OR NEGLIGENCE ON A PART OF THE OWNER.

REMOVE AND IMMEDIATELY REPLACE ALL PLANTS, FOUND TO BE UNSATISFACTORY DURING THE INITIAL PLANTING INSTALLATION.

ACCEPTANCE

CODES. PERMITS AND FEES

CONSTRUCTION SET.

PART 2 - PRODUCTS

MATERIALS

DURING THE STORAGE PERIOD.

NOT ACCEPTABLE.

a. NO PLANTS SHALL BE LOOSE IN THE CONTAINER.

LANDSCAPE ARCHITECT

SHOW VIGOROUS BARK ON ALL EDGES.

PLANT LIST.

- TO THE GROUND.

LANDSCAPE SPECIFICATIONS

PROVIDE TREES, SHRUBS, GROUND COVERS, SOD, AND ANNUALS/PERENNIALS AS SHOWN AND SPECIFIED ON THE

2. TREES, SHRUBS, GROUND COVERS, AND ANNUALS/PERENNIALS.

4. TOP SOIL, MULCH AND PLANTING ACCESSORIES.

1. IRRIGATION SYSTEM; SEE IRRIGATION SPECIFICATIONS (SHEET L-2.2)

COMPLY WITH SIZING AND GRADING STANDARDS OF THE LATEST EDITION OF "AMERICAN STANDARD FOR NURSERY STOCK". A PLANT SHALL BE DIMENSIONED AS IT STANDS IN ITS NATURAL POSITION.

PROTECT EXISTING UTILITIES, PAVING, AND OTHER FACILITIES FROM DAMAGE CAUSED BY LANDSCAPE

DO NOT BEGIN LANDSCAPE ACCESSORY WORK BEFORE COMPLETION OF FINAL GRADING OR SURFACING.

WARRANT PLANT MATERIAL TO REMAIN ALIVE, BE HEALTHY AND IN A VIGOROUS CONDITION FOR A PERIOD OF 1 YEAR AFTER COMPLETION AND FINAL ACCEPTANCE OF ENTIRE PROJECT

MAINTAIN AND PROTECT PLANT MATERIAL, LAWNS, AND IRRIGATION UNTIL FINAL ACCEPTANCE IS MADE.

INSPECTION OF PLANTED AREAS WILL BE MADE BY THE OWNER'S REPRESENTATIVE.

1. PLANTED AREAS WILL BE ACCEPTED PROVIDED ALL REQUIREMENTS, INCLUDING MAINTENANCE, HAVE BEEN COMPLIED WITH AND PLANT MATERIALS ARE ALIVE AND IN A HEALTHY, VIGOROUS CONDITION.

UPON ACCEPTANCE, THE CONTRACTOR SHALL COMMENCE THE SPECIFIED PLANT MAINTENANCE.

OBTAIN ANY NECESSARY PERMITS FOR THIS SECTION OF WORK AND PAY ANY FEES REQUIRED FOR PERMITS.

THE ENTIRE INSTALLATION SHALL FULLY COMPLY WITH ALL LOCAL AND STATE LAWS AND ORDINANCES, AND WITH ALL ESTABLISHED CODES APPLICABLE THERETO; ALSO AS DEPICTED ON THE LANDSCAPE AND IRRIGATION

PLANTS: PROVIDE TYPICAL OF THEIR SPECIES OR VARIETY; WITH NORMAL, DENSELY DEVELOPED BRANCHES AND VIGOROUS, FIBROUS ROOT SYSTEMS. PROVIDE ONLY SOUND, HEALTHY, VIGOROUS PLANTS FREE FROM DEFECTS, DISFIGURING KNOTS, SUN SCALD INJURIES, FROST CRACKS, ABRASIONS OF THE BARK, PLANT DISEASES, INSECT EGGS, BORERS, AND ALL FORMS OF INFESTATION. ALL PLANTS SHALL HAVE A FULLY DEVELOPED FORM WITHOUT VOIDS AND OPEN SPACES. PLANTS HELD ON STORAGE WILL BE REJECTED IF THEY SHOW SIGNS OF GROWTH

1. BALLED AND PLANTS WRAPPED WITH BURLAP, TO HAVE FIRM, NATURAL BALLS OF EARTH OF SUFFICIENT DIAMETER AND DEPTH TO ENCOMPASS THE FIBROUS AND FEEDING ROOT SYSTEM NECESSARY FOR FULL RECOVERY OF THE PLANT. PROVIDE BALL SIZES COMPLYING WITH THE LATEST EDITION OF THE "AMERICAN STANDARD FOR NURSERY STOCK". CRACKED OR MUSHROOMED BALLS, OR SIGNS OF CIRCLING ROOTS ARE

2. CONTAINER- GROWN STOCK: GROWN IN A CONTAINER FOR SUFFICIENT LENGTH OF TIME FOR THE ROOT SYSTEM TO HAVE DEVELOPED TO HOLD ITS SOIL TOGETHER, FIRM AND WHOLE.

b. CONTAINER STOCK SHALL NOT BE POT BOUND.

3. PLANTS PLANTED IN ROWS SHALL BE MATCHED IN FORM.

4. PLANTS LARGER THAN THOSE SPECIFIED IN THE PLANT LIST MAY BE USED WHEN ACCEPTABLE TO THE a. IF THE USE OF LARGER PLANTS IS ACCEPTABLE, INCREASE THE SPREAD OF ROOTS OR ROOT BALL IN

PROPORTION TO THE SIZE OF THE PLANT. 5. THE HEIGHT OF THE TREES, MEASURED FROM THE CROWN OF THE ROOTS TO THE TOP OF THE TOP BRANCH, SHALL NOT BE LESS THAN THE MINIMUM SIZE DESIGNATED IN THE PLANT LIST. 6. NO PRUNING WOUNDS SHALL BE PRESENT WITH A DIAMETER OF MORE THAN 1" AND SUCH WOUNDS MUST

7. EVERGREEN TREES SHALL BE BRANCHED TO THE GROUND OR AS SPECIFIED IN PLANT LIST. 8. SHRUBS AND SMALL PLANTS SHALL MEET THE REQUIREMENTS FOR SPREAD AND HEIGHT INDICATED IN THE

a. THE MEASUREMENTS FOR HEIGHT SHALL BE TAKEN FROM THE GROUND LEVEL TO THE HEIGHT OF THE TOP OF THE PLANT AND NOT THE LONGEST BRANCH.

b. SINGLE STEMMED OR THIN PLANTS WILL NOT BE ACCEPTED. c. SIDE BRANCHES SHALL BE GENEROUS, WELL-TWIGGED, AND THE PLANT AS A WHOLE WELL-BUSHED

d. PLANTS SHALL BE IN A MOIST, VIGOROUS CONDITION, FREE FROM DEAD WOOD, BRUISES, OR OTHER ROOT OR BRANCH INJURIES.

TOPSOIL: SHALL BE FERTILE, FRIABLE, NATURAL TOPSOIL OF LOAMY CHARACTER, WITHOUT ADMIXTURE OF SUBSOIL MATERIAL, OBTAINED FROM A WELL-DRAINED ARABLE SITE, REASONABLY FREE FROM CLAY, LUMPS, COARSE SANDS, STONES, ROOTS, STICKS, AND OTHER FOREIGN MATERIALS, WITH ACIDITY RANGE OF BETWEEN PH 6.0 AND 6.8.

NOTE: ALL PLANTING AREAS SHALL BE CLEANED OF CONSTRUCTION DEBRIS (IE. CONCRETE, RUBBLE, STONES, BUILDING MATERIAL, ETC.) PRIOR TO ADDING AND SPREADING OF THE TOP SOIL.

- 1. SOD AREAS: SPREAD A MINIMUM 4" LAYER OF TOP SOIL AND RAKE SMOOTH. 2. PLANTING BED AREAS: SPREAD A MINIMUM 4" LAYER OF TOP SOIL AND RAKE SMOOTH.
- 3. LANDSCAPE ISLANDS/MEDIANS: FRACTURE/LOOSEN EXISTING SUBGRADE TO A MINIMUM 24" DEPTH. REMOVE AND REPLACE ANY SUBGRADE UNSUITABLE FOR PLANTING. ONCE SUBGRADE IS CLEAN OF DEBRIS AND LOOSENED, ADD TOPSOIL TO A MINIMUM BERM 6"-8" HEIGHT ABOVE ISLAND CURBING.
- 4. ANNUAL/PERENNIAL BED AREAS: ADD A MINIMUM OF 4" ORGANIC MATTER AND TILL TO A MINIMUM 12" DEPTH. MULCH: TYPE SELECTED DEPENDENT ON REGION AND AVAILABILITY; SEE LANDSCAPE PLANS FOR TYPE OF MUCH
- TO BE USED. HOLD MULCH 4" FROM TREE TRUNKS AND SHRUB STEMS. 1. HARDWOOD: 6 MONTH OLD WELL ROTTED DOUBLE SHREDDED NATIVE HARDWOOD BARK MULCH NOT
- LARGER THAN 4" IN LENGTH AND 1/2" IN WIDTH, FREE OF WOOD CHIPS AND SAWDUST. INSTALL MINIMUM DEPTH OF 3". 2. PINE STRAW: PINE STRAW TO BE FRESH HARVEST, FREE OF DEBRIS, BRIGHT IN COLOR. BALES TO BE WIRED
- AND TIGHTLY BOUND. NEEDLES TO BE DRY. INSTALL MINIMUM DEPTH OF 3' 3. RIVER ROCK: (COLOR) LIGHT GRAY TO BUFF TO DARK BROWN, WASHED RIVER ROCK, 1" - 3" IN SIZE. INSTALL IN SHRUB BEDS TO AN EVEN DEPTH OF 3". WEED CONTROL BARRIER TO BE INSTALLED UNDER ALL ROCK
- MULCH AREAS. USE CAUTION DURING INSTALLATION NOT TO DAMAGE PLANT MATERIAL. 4. MINI NUGGETS: INSTALL TO A MINIMUM DEPTH OF 2"-3" AT ALL LOCATIONS OF ANNUAL AND PERENNIAL BEDS. LIFT THE STEMS AND LEAVES OF THE ANNUALS AND CAREFULLY SPREAD THE MULCH TO AVOID INJURING THE PLANTS. GENTLY BRUSH THE MULCH OFF THE PLANTS.

GUYING/STAKING:

ACCESSORIES

- 1. ARBORTIE: GREEN (OR WHITE) STAKING AND GUYING MATERIAL TO BE FLAT, WOVEN, POLYPROPYLENE MATERIAL, ¾" WIDE 900 LB. BREAK STRENGTH. ARBORTIE SHALL BE FASTENED TO STAKES IN A MANNER WHICH PERMITS TREE MOVEMENT AND SUPPORTS THE TREE.
- 2. REMOVE GUYING/STAKING AFTER ONE YEAR FROM PLANTING.

TREE WRAP: TREE WRAPS SHOULD BE USED ON YOUNG, NEWLY PLANTED THIN-BARKED TREES (CHERRY, CRABAPPLE, HONEY LOCUST, LINDEN, MAPLE, MOUNTAIN ASH, PLUM) THAT ARE MOST SUSCEPTIBLE TO SUN SCALD/SUNBURN, STANDARD WATERPROOFED TREE WRAPPING PAPER, 2-1/2" WIDE, MADE OF 2 LAYERS OF CREPE DRAFT PAPER WEIGHING NOT LESS THAN 30 LBS. PER REAM, CEMENTED TOGETHER WITH ASPHALT. WRAP THE TREE IN THE FALL AND LEAVE THE WRAP IN PLACE THROUGHOUT THE WINTER AND EARLY SPRING. TREE WRAPS ARE TEMPORARY AND NO LONGER NEEDED ONCE TREES DEVELOP CORKY BARK.

PART 3 - EXECUTION

INSPECTION PRIOR TO BEGINNING WORK, THE LANDSCAPE CONTRACTOR SHALL INSPECT THE SUBGRADE, GENERAL SITE CONDITIONS, VERIFY ELEVATIONS, UTILITY LOCATIONS, IRRIGATION, APPROVE TOP SOIL PROVIDED BY THE GENERAL CONTRACTOR AND OBSERVE THE SITE CONDITIONS UNDER WHICH THE WORK IS TO BE DONE. NOTIFY THE GENERAL CONTRACTOR OF ANY UNSATISFACTORY CONDITIONS, AND WORK SHALL NOT PROCEED UNTIL SUCH CONDITIONS HAVE BEEN CORRECTED AND ARE ACCEPTABLE TO THE LANDSCAPE CONTRACTOR.

PREPARATION PLANTING SHALL BE PERFORMED ONLY BY EXPERIENCED WORKMEN FAMILIAR WITH PLANTING PROCEDURES UNDER THE SUPERVISION OF A QUALIFIED SUPERVISOR.

LOCATE PLANTS AS INDICATED ON THE PLANS OR AS APPROVED IN THE FIELD AFTER STAKING BY THE LANDSCAPE CONTRACTOR, IF OBSTRUCTIONS ARE ENCOUNTERED THAT ARE NOT SHOWN ON THE DRAWINGS, DO NOT PROCEED WITH PLANTING OPERATIONS UNTIL ALTERNATE PLANT LOCATIONS HAVE BEEN SELECTED AND APPROVED BY THE LANDSCAPE ARCHITECT; SPACING OF PLANT MATERIAL SHALL BE AS SHOWN ON THE LANDSCAPE PLAN.

EXCAVATE CIRCULAR PLANT PITS WITH VERTICAL SIDES, EXCEPT FOR PLANTS SPECIFICALLY INDICATED TO BE PLANTED IN BEDS. PROVIDE SHRUB PITS AT LEAST 12" GREATER THAN THE DIAMETER OF THE ROOT SYSTEM AND 24" GREATER FOR TREES. DEPTH OF PIT SHALL ACCOMMODATE THE ROOT SYSTEM. PROVIDE UNDISTURBED SUB GRADE TO HOLD ROOT BALL AT NURSERY GRADE AS SHOWN ON THE DRAWINGS.

INSTALLATION

SET PLANT MATERIAL IN THE PLANTING PIT TO PROPER GRADE AND ALIGNMENT. SET PLANTS UPRIGHT, PLUMB, AND FACED TO GIVE THE BEST APPEARANCE OR RELATIONSHIP TO EACH OTHER OR ADJACENT STRUCTURE. SET PLANT MATERIAL 2" - 3" ABOVE THE FINISH GRADE. NO FILLING WILL BE PERMITTED AROUND TRUNKS OR STEMS. BACKFILL THE PIT WITH TOPSOIL MIX AND EXCAVATED MATERIAL. DO NOT USE FROZEN OR MUDDY MIXTURES FOR BACKFILLING. FORM A RING OF SOIL AROUND THE EDGE OF EACH PLANTING PIT TO RETAIN WATER.

AFTER BALLED AND WRAPPED IN BURLAP PLANTS ARE SET, MUDDLE PLANTING SOIL MIXTURE AROUND BASES OF BALLS AND FILL ALL VOIDS. 1. REMOVE ALL BURLAP, ROPES, AND WIRES FROM THE TOP 1/3 OF THE ROOT BALL

SPACE GROUND COVER PLANTS IN ACCORDANCE WITH INDICATED DIMENSIONS. ADJUST SPACING AS NECESSARY TO EVENLY FILL PLANTING BED WITH INDICATED QUANTITY OF PLANTS. PLANT TO WITHIN 24" OF THE TRUNKS OF TREES AND SHRUBS WITHIN PLANTING BED AND TO WITHIN 18" OF EDGE OF BED.

MULCHING:

1. MULCH TREE AND SHRUB PLANTING PITS AND SHRUB BEDS WITH REQUIRED MULCHING MATERIAL (SEE LANDSCAPE PLAN FOR MULCH TYPE); DEPTH OF MULCH AS NOTED ABOVE. HOLD MULCH BACK 4" AWAY FROM TREE TRUNKS AND SHRUB STEMS. THOROUGHLY WATER MULCHED AREAS. AFTER WATERING, RAKE MULCH TO PROVIDE A UNIFORM FINISHED SURFACE.

DECORATIVE STONE: (WHERE INDICATED ON LANDSCAPE PLAN)

1. INSTALL WEED CONTROL BARRIER OVER SUB-GRADE PRIOR TO INSTALLING STONE. LAP 6" ON ALL SIDES. 2. PLACE STONE WITHOUT DAMAGING WEED BARRIER. 3. ARRANGE STONES FOR BEST APPEARANCE AND TO COVER ALL WEED BARRIER FABRIC.

WRAPPING, GUYING, STAKING: 1. INSPECT TREES FOR INJURY TO TRUNKS, EVIDENCE OF INSECT INFESTATION, AND IMPROPER PRUNING BEFORE WRAPPING.

2. WRAPPING:

- a. WRAP TRUNKS OF ALL YOUNG NEWLY PLANTED TREES KNOWN TO HAVE THIN BARK. WRAP SPIRALLY FROM BOTTOM TO TOP WITH SPECIFIED TREE WRAP AND SECURE IN PLACE. b. OVERLAP ½ THE WIDTH OF THE TREE WRAP STRIP AND COVER THE TRUNK FROM THE GROUND TO
- THE HEIGHT OF THE SECOND BRANCH.
- c. SECURE TREE WRAP IN PLACE WITH TWINE WOUND SPIRALLY DOWNWARD IN THE OPPOSITE
- DIRECTION, TIED AROUND THE TREE IN AT LEAST 3 PLACES IN ADDITION TO THE TOP AND BOTTOM. d. WRAP THE TREES IN THE FALL AND LEAVE THE WRAP IN PLACE THROUGHOUT THE WINTER AND EARLY SPRING
- e. TREE WRAPS ARE TEMPORARY AND NO LONGER NEEDED ONCE THE TREES DEVELOP CORKY BARK. 3. STAKING/GUYING:
- a. STAKE/GUY ALL TREES IMMEDIATELY AFTER LAWN SODDING OPERATIONS AND PRIOR TO ACCEPTANCE.
- b. STAKE DECIDUOUS TREES 2" CALIPER AND LESS. STAKE EVERGREEN TREES UNDER 7'-0" TALL. 4. STAKES ARE PLACED IN LINE WITH PREVAILING WIND DIRECTION AND DRIVEN INTO UNDISTURBED SOIL.
- 5. TIES ARE ATTACHED TO THE TREE, USUALLY AT THE LOWEST BRANCH. a. GUY DECIDUOUS TREES OVER 2" CALIPER. GUY EVERGREEN TREES 7'-0" TALL AND OVER. i. GUY WIRES TO BE ATTACHED TO THREE STAKES DRIVEN INTO UNDISTURBED SOIL, WITH ONE STAKE
 - PLACED IN THE DIRECTION OF THE PREVAILING WIND.
- ii. TIES ARE ATTACHED TO THE TREE AS HIGH AS PRACTICAL. 6. THE AXIS OF THE STAKE SHOULD BE AT 90-DEGREE ANGLE TO THE AXIS ON THE PULL OF THE GUY WIRE. 7. REMOVE ALL GUYING AND STAKING AFTER ONE YEAR FROM PLANTING.

PRUNING 1. PRUNE DECIDUOUS TREES AND EVERGREENS ONLY TO REMOVE BROKEN OR DAMAGED BRANCHES.

WORKMANSHIP

DURING LANDSCAPE/IRRIGATION INSTALLATION OPERATIONS, ALL AREAS SHALL BE KEPT NEAT AND CLEAN. PRECAUTIONS SHALL BE TAKEN TO AVOID DAMAGE TO EXISTING STRUCTURES. ALL WORK SHALL BE PERFORMED IN A SAFE MANNER TO THE OPERATORS, THE OCCUPANTS AND ANY PEDESTRIANS.

UPON COMPLETION OF INSTALLATION OPERATIONS, ALL EXCESS MATERIALS, EQUIPMENT, DEBRIS AND WASTE MATERIAL SHALL BE CLEANED UP AND REMOVED FROM THE SITE; UNLESS PROVISIONS HAVE BEEN GRANTED BY THE OWNER TO USE ON-SITE TRASH RECEPTACLES. SWEEP PARKING AND WALKS CLEAN OF DIRT AND DEBRIS. REMOVE ALL PLANT TAGS AND OTHER DEBRIS FROM LAWNS AND PLANTING AREAS.

ANY DAMAGE TO THE LANDSCAPE, THE STRUCTURE, OR THE IRRIGATION SYSTEM CAUSED BY THE LANDSCAPE CONTRACTOR SHALL BE REPAIRED BY THE LANDSCAPE CONTRACTOR WITHOUT CHARGE TO THE OWNER.

MAINTENANCE CONTRACTOR SHALL PROVIDE MAINTENANCE UNTIL WORK HAS BEEN ACCEPTED BY THE OWNER'S REPRESENTATIVE.

MAINTENANCE SHALL INCLUDE MOWING, FERTILIZING, MULCHING, PRUNING, CULTIVATION, WEEDING, WATERING, AND APPLICATION OF APPROPRIATE INSECTICIDES AND FUNGICIDES NECESSARY TO MAINTAIN PLANTS AND LAWNS FREE OF INSECTS AND DISEASE. 1. RE-SET SETTLED PLANTS TO PROPER GRADE AND POSITION. RESTORE PLANTING SAUCER AND ADJACENT

- MATERIAL AND REMOVE DEAD MATERIAL. 2. REPAIR GUY WIRES AND STAKES AS REQUIRED. REMOVE ALL STAKES AND GUY WIRES AFTER 1 YEAR.
- 3. CORRECT DEFECTIVE WORK AS SOON AS POSSIBLE AFTER DEFICIENCIES BECOME APPARENT AND WEATHER AND SEASON PERMIT.
- 4. WATER TREES, PLANTS AND GROUND COVER BEDS WITHIN THE FIRST 24 HOURS OF INITIAL PLANTING, AND NOT LESS THAN TWICE PER WEEK UNTIL FINAL ACCEPTANCE.

